

Rick Thoman

Alaska Center for Climate Assessment and Policy
University of Alaska Fairbanks



## Summer 2023 Alaska Weather & Climate Highlights

Utqiagvik average temperature 43.2F, warmest summer on record



Beaufort Sea August average sea ice extent 4th lowest on record



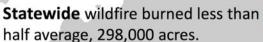
Statewide 19,000 lightning strikes July 24-25th, highest 1-day total since July 2019

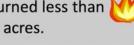
West Coast/Interior rare low elevation summer snow June 1-2

Nome 53 days with rain, 3rd highest past 80 summers



Fairbanks average temperature 62.9F, 3rd warmest summer on record





Gulkana driest summer since 2004: only 43% normal rainfall

Anchorage 48 days with rain, 2<sup>nd</sup> highest summer total

Juneau August 6th severe Mendenhall River flooding from glacier lake outburst

King Salmon 2<sup>nd</sup> wettest summer: 141 percent of normal Homer wettest summer: rainfall 233 percent of normal

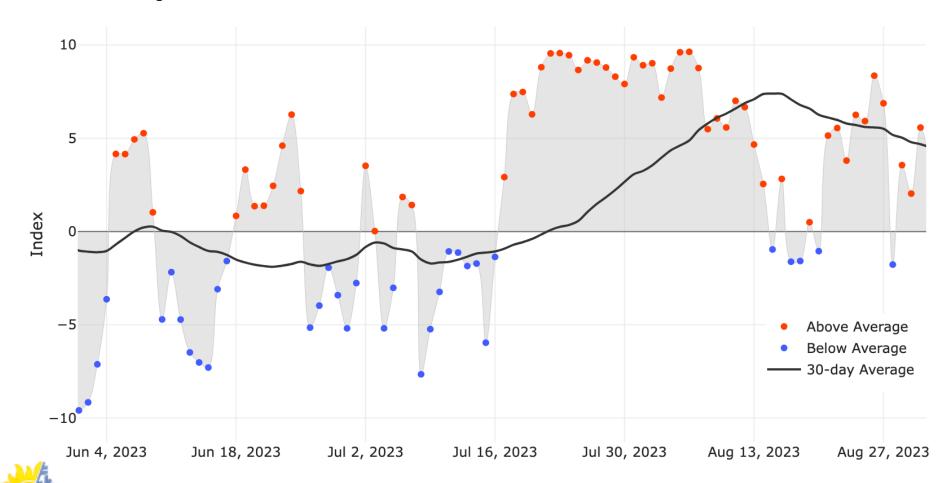
> Sitka average temperature 58.0F, 3rd warmest summer on record



Data sources: NOAA/NCEI & NWS, Alaska Fire Service All data preliminary and subject to change

# **Alaska Daily Temperature Index**

Alaska Statewide Temperature Index June 1 to August 31, 2023

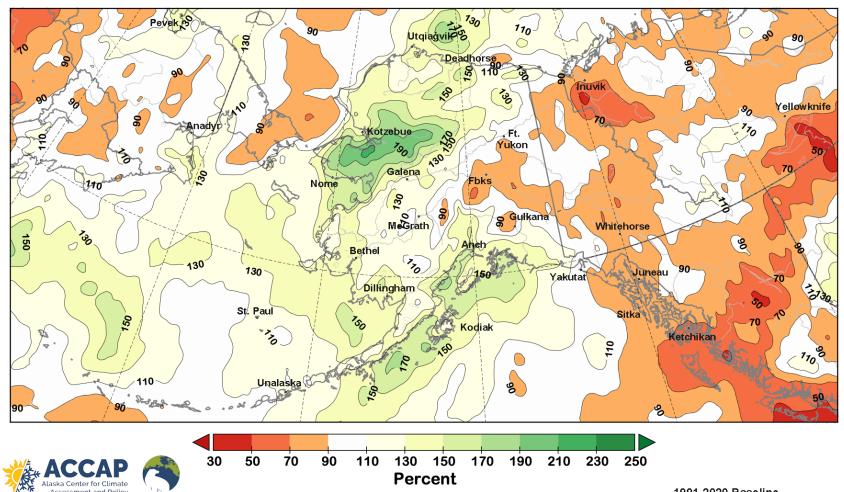




# **Dramatic Precipitation Differences**

#### **Total Precipitation: Percent of Normal**

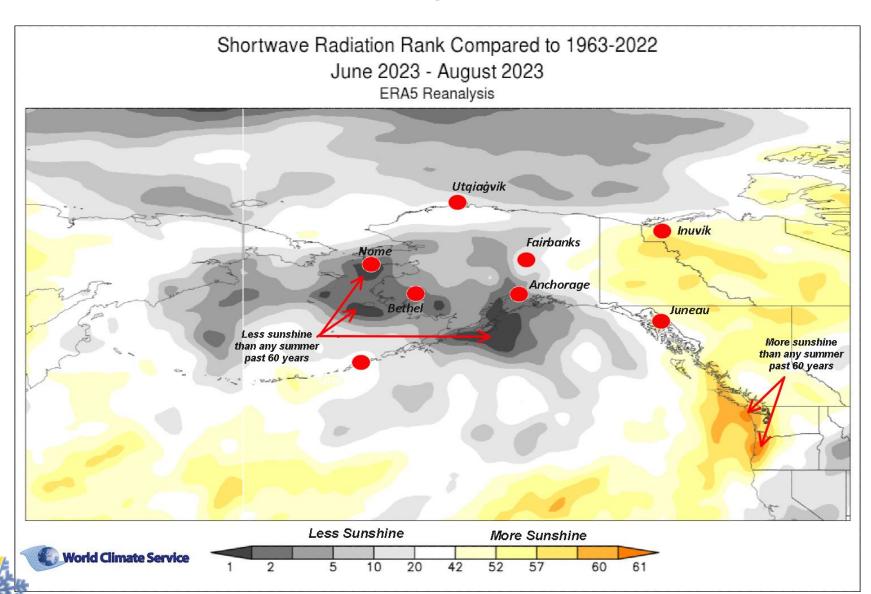
Summer (June through August) 2023



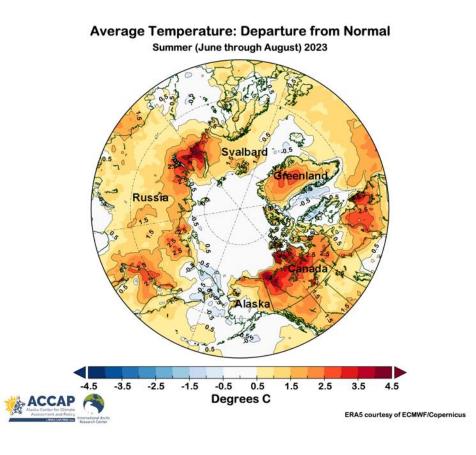


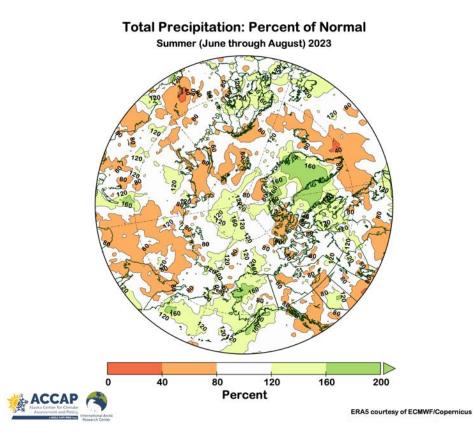
1991-2020 Baseline ERA5 courtesy of ECMWF/Copernicus

# **How Gray was It?**



### **Summer 2023 Arctic-wide**



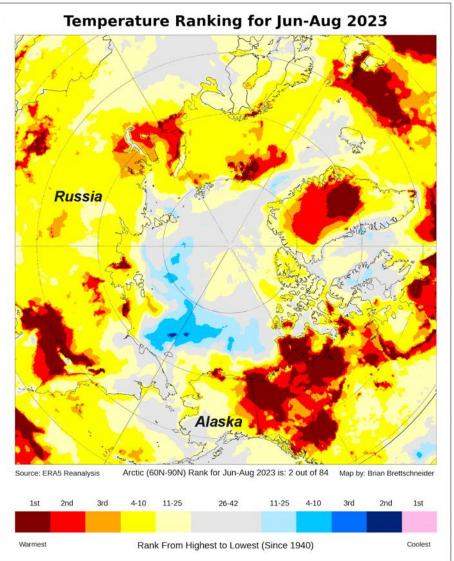


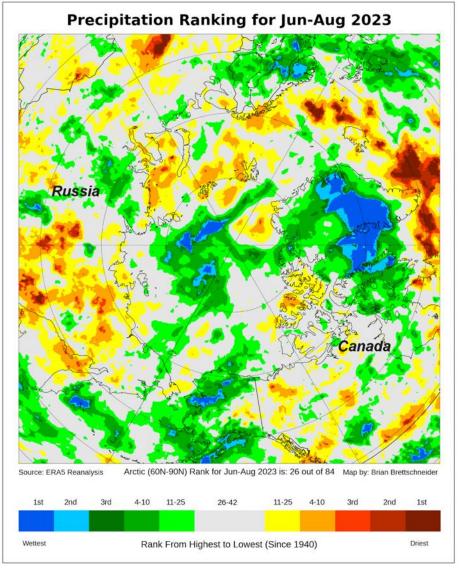
Temperature Departures from Average

Precipitation Percent of Average



### **Summer 2023 Arctic-wide**





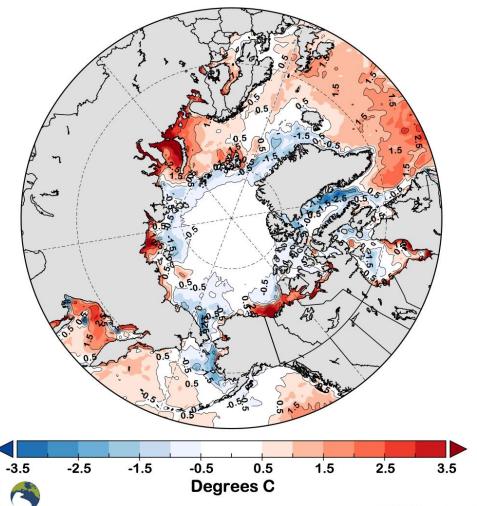


Data: ERA5 courtesy of EMCWF/Copernicus Graphics courtesy B. Brettschneider/NWS Alaska Region

## **Summer 2023 Ocean Temperatures**

#### **Average Sea Surface Temperature Departure from Normal**

Summer (June through August) 2023





# Northwest North America 2023 Wildfire



Graphic from NASA/FIRMS

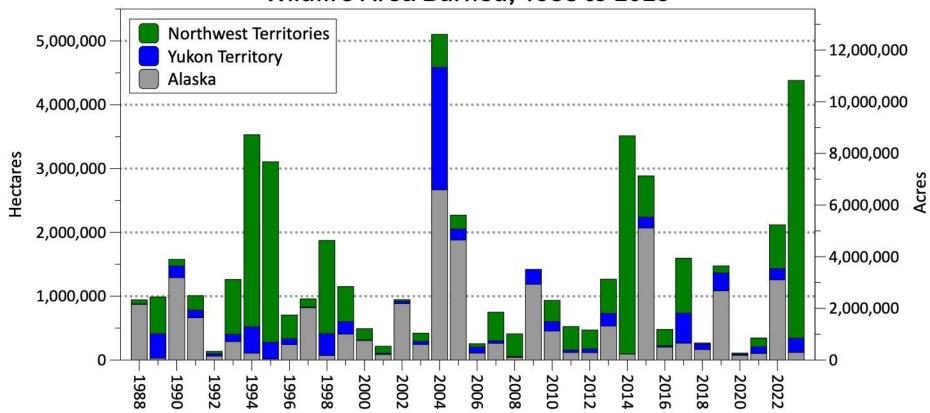
Acreage burned from:

AICC (Alaska), CIFFC (Canada)



#### Northern North American Wildfire

Alaska, Yukon Territory & Northwest Territories Wildfire Area Burned, 1988 to 2023



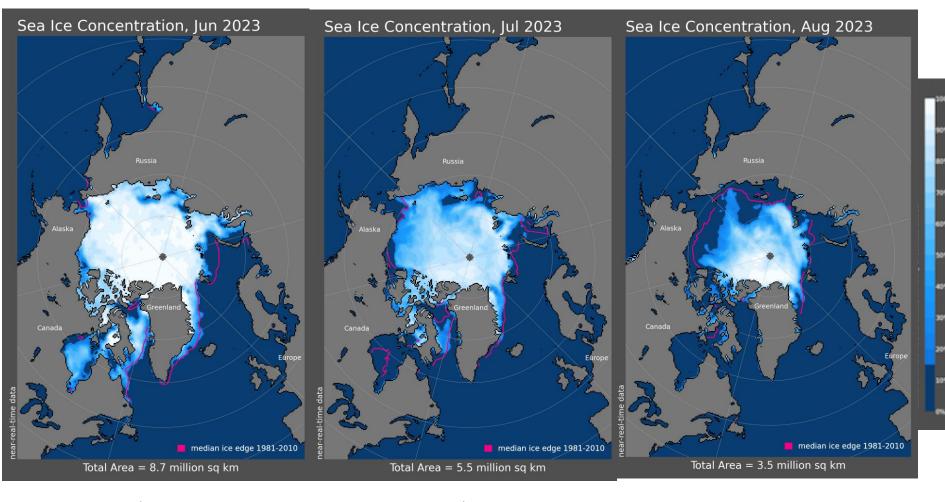


Data sources: NWT: Environment and Natural Resources
YT: Wildland Fire Management

AK: Alaska Interagency Coordination Center

Updated Sept 9, 2023

#### **Arctic Sea Ice Extent: Summer 2023**



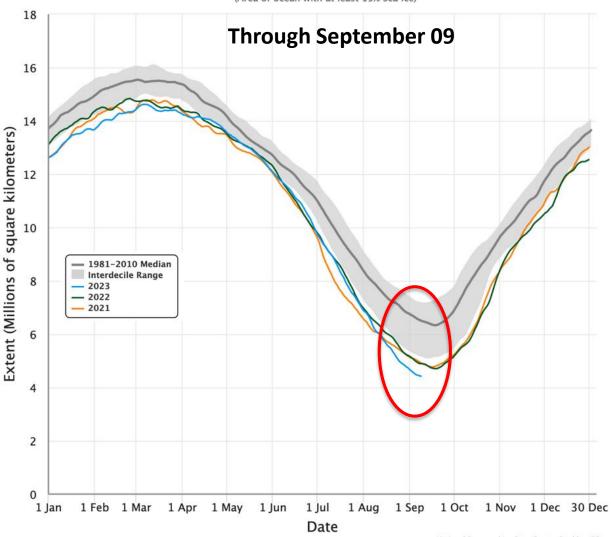
**Since 1979** 



### **2023 Daily Arctic Sea Ice Extent**

#### Arctic Sea Ice Extent

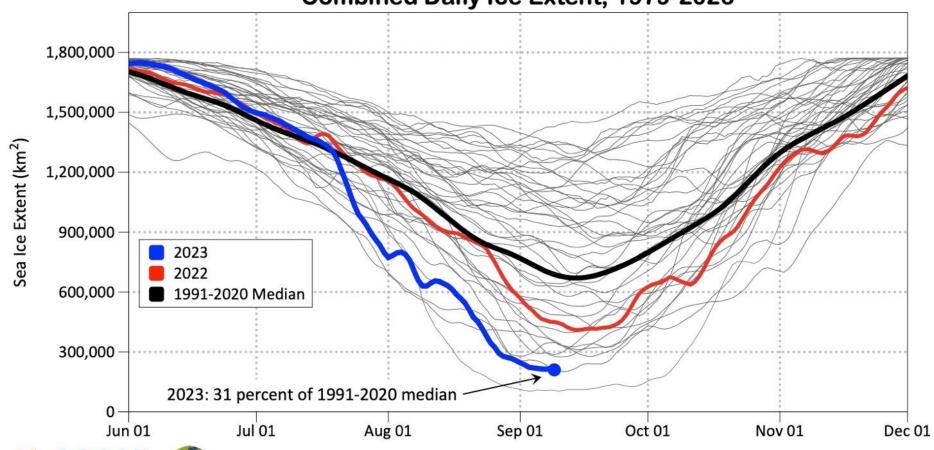
(Area of ocean with at least 15% sea ice)





### Summer Sea Ice Around Alaska

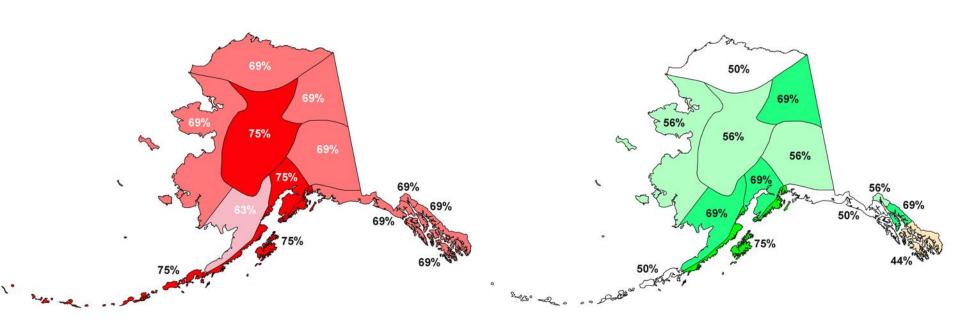
Chukchi & Beaufort Seas Combined Daily Ice Extent, 1979-2023





Data source: NSIDC Sea Ice Index, Version 3 Updated through September 9, 2023

# El Niño is Here What does that Mean?



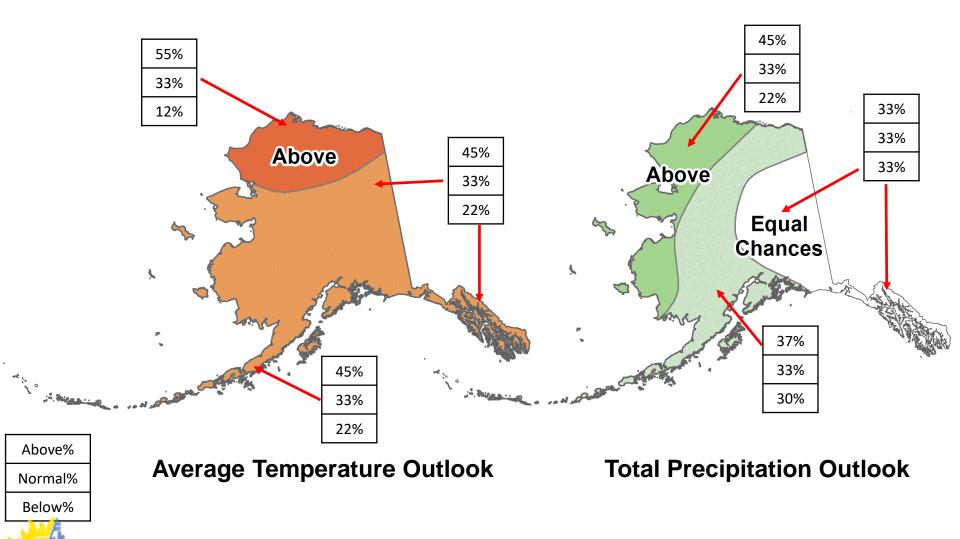
Percent Autumns with Average Temperature above average

Percent Autumns with Total Precipitation above Average

16<sup>th</sup> El Niño Autumns since 1976: 1976, 1977, 1979, 1982, 1986, 1987, 1991, 1994, 1997, 2002, 2004, 2006, 2009, 2014, 2015, 2018

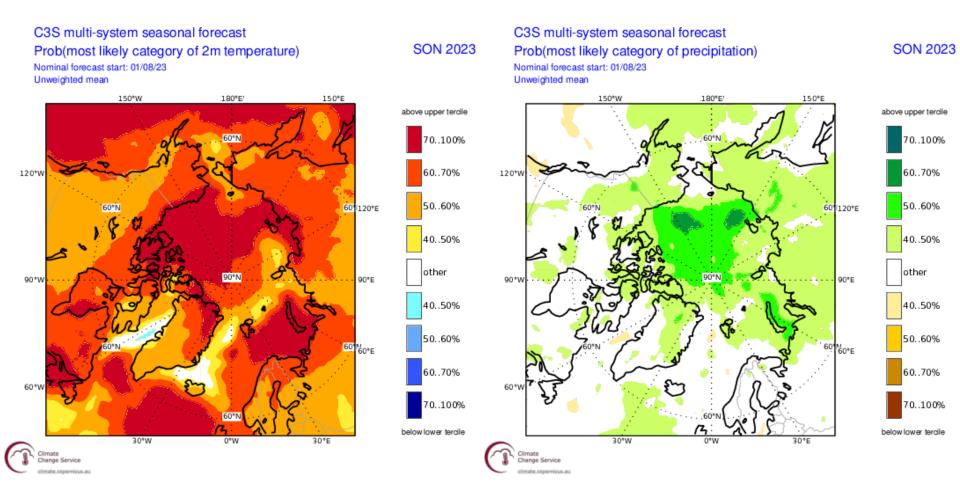


# NOAA/NWS Climate Prediction Center September to November 2023 Outlook



#### Autumn 2023

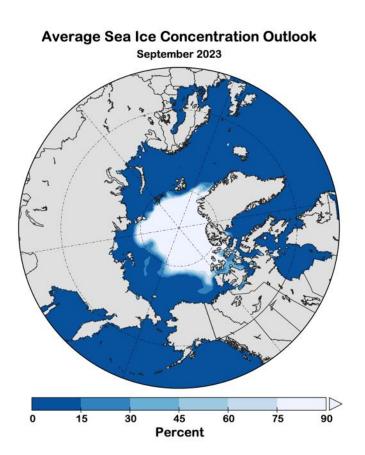
#### **Arctic Temperature and Precipitation Outlook**

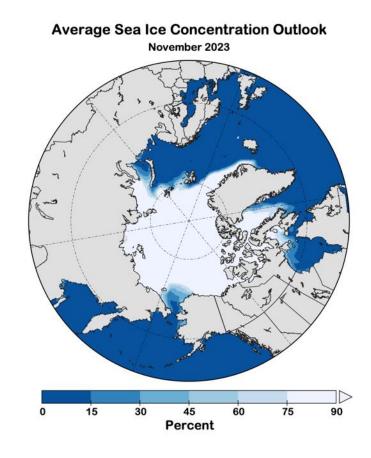




Outlooks courtesy Copernicus C3S (Climate Change Service)

#### **Autumn 2023 Sea Ice Outlook**







Data: NOAA/Climate Prediction Center Exp. Sea Ice Outlook
Outlook produced from late August 2023 data

# Thanks very much



Summer Solstice at Sitka Photo: SEDA

